## Landscape and Visual Impact Appraisal Part 2

VIEWPOINTS 1-30

PHOTOMONTAGES A - H

Former Secondary School Site,

Carn Thomas, Hugh Town, St Mary's

Isles of Scilly

Prepared for LiveWest

By Foxford Design



## **RECEIVED**

By Liv Rickman at 1:06 pm, Apr 03, 2024

Views

Taken with Full Frame Canon EOS 6D Mark II with - 50mmf/1.4USM lens Photo – Image size 390x260 Present as 360 x 240mm (Image "Enlargement" - 92,3%) 92.3% Reference Image Presented Field of View HxV 39.6° x 27°

Data shown

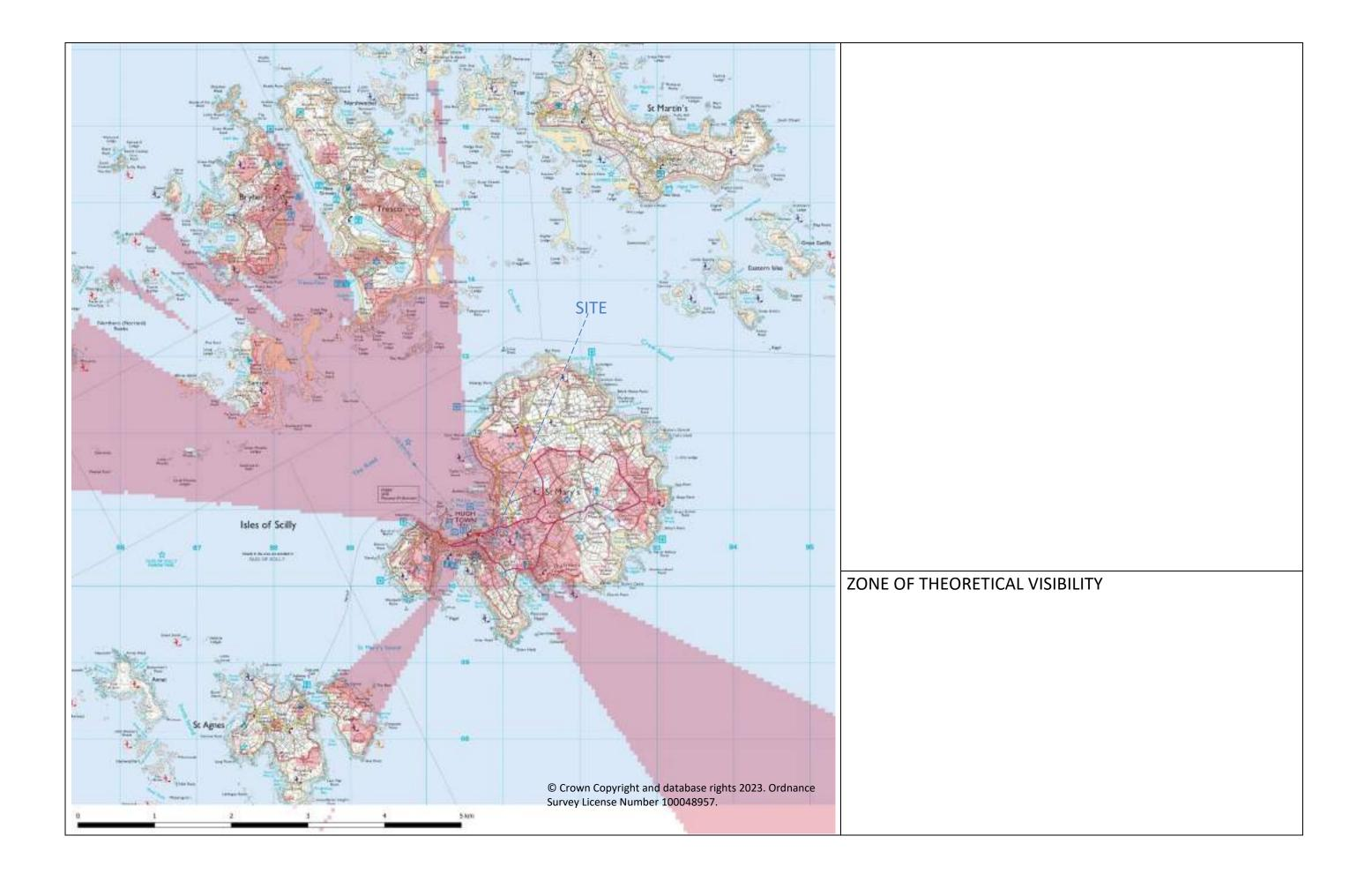
Distance from site: measured from Google Earth

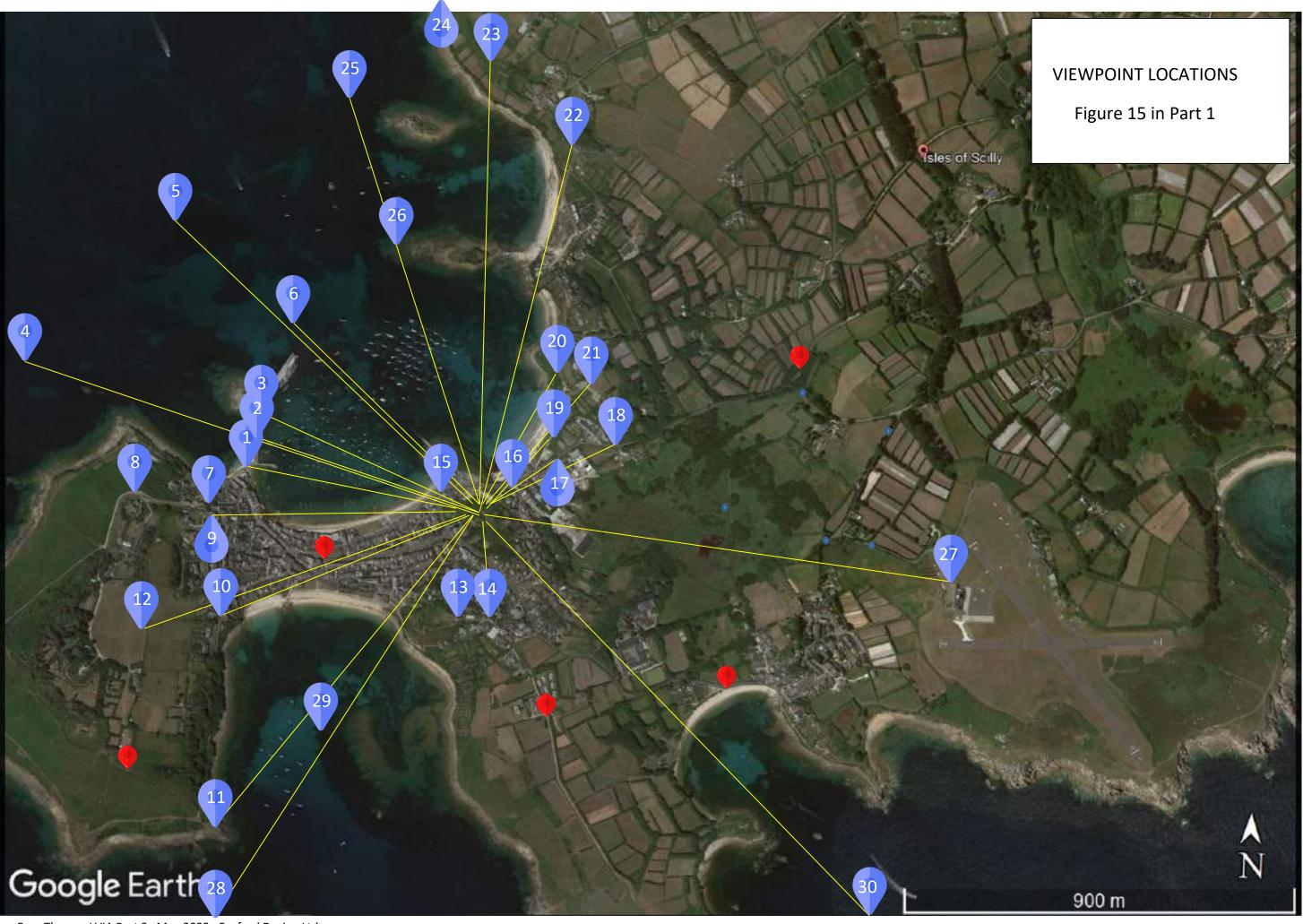
Bearing: taken in using Google Earth

GPS coordinate taken from Camera's GPS Lat: 49 55 6.5 N Long: 06 19 40.5 W Height taken from Google Earth Our photo ref: IMG xxx

Panorama- photo stitched with Photoshop Elements 2022 – for use for illustration purposes only









Location:

View from Quay / Harbour looking south east towards site

Distance from site: 555m

Bearing: 100°

GPS coordinate: Lat:49 54 58.6 N Long: 06 19 3.8 W Height 3m Our photo ref: IMG 5878



VIEWPOINT 2 See Photomontage A Location:

View from Quay looking south east towards site

Distance from site: 545m

Bearing: 105°

GPS coordinate: Lat:49 55 0.7 N Long: 06 19 2.7 W Height 2m Our photo ref: IMG 5891




Location:

View from northern end of the Quay looking south east towards site

Distance from site: 555m

Bearing: 110°

GPS coordinate: Lat:49 55 2.8 N Long: 06 19 2.1 W Height 2m Our photo ref: IMG 6413




Location:

View from sea to the west of the Quay looking east south east in the direction of the site

Distance from site: 1.23km

Bearing: 105°

GPS coordinate: Lat:49 55 6.5 N Long: 06 19 40.5 W
Height 0m Our photo ref: IMG 7078-lightened



Location:

View from The Road out to sea north west of St Marys Pool looking south east towards the site

Distance from site: 1.00km

Bearing: 130°

GPS coordinate: Lat:49 55 17.2 N Long: 06 19 14.3 W Height 0m Our photo ref: IMG 7100



Location:

View from boat leaving St Marys Pool looking south east towards site

Distance from site: 620m

Bearing: 130°

GPS coordinate: Lat:49 55 11.0 N Long: 06 19 1.3 W Height 0m Our photo ref: IMG 6048




Viewpoint 7

Location:

View from lane, (Garrison Hill) near Garrison Gate looking across Town Beach towards the site

Distance from site: 615m

Bearing: 90°
GPS coordinate: Lat:49 54 56.6 N Long: 06 19 8.0 W
Height 16m Our photo ref: 7332



Viewpoint 8

Location:


View from road near Star Castle Hotel looking across St Marys Pool towards the site.

Distance from site: 770m

Bearing: 90°

GPS coordinate: Lat:49 54 56.6 N Long: 06 19 14.9 W Height 25m Our photo ref: 6420

## Porthloo



Panorama at Viewpoint 8P

Panoramic View from near Star Castle Hotel looking across St Marys Pool towards the site.

Distance from site: 770m

Bearing: 90°

GPS coordinate: Lat:49 54 56.6 N Long: 06 19 14.9 W Height 25m Our photo ref: 6420



VIEWPOINT 9 See Photomontage B

Location:

View from the Battery near Garrison Gate looking east towards site

Distance from site: 620m

Bearing: 85°

GPS coordinate: Lat:49 54 55.0 N Long: 06 19 7.3 W

Height 19m Our photo ref: IMG 5904



VIEWPOINT 10 See Photomontage C Location:

View from Upper Benham Battery looking north east towards the site

Distance from site: 650m

Bearing: 65°

GPS coordinate: Lat:49 54 47.6 N Long: 06 19 5.7 W Height 15m Our photo ref: IMG 5941



PANORAMA OF VIEWPOINT 10P

View from Upper Benham Battery looking north east towards the site

Distance from site: 650m

Bearing: 65°
GPS coordinate: Lat:49 54 47.6 N Long: 06 19 5.7 W
Height 15m Our photo ref: IMG 5939-5944



Location:

View from Morning Point looking north east towards site

Distance from site: 945m

Bearing: 40°

GPS coordinate: Lat:49 54 32.3 N Long: 06 19 5.4 W

Height 4m Our photo ref: IMG 5965



Viewpoint 12

Location:

View from playing fields on The Garrison, looking east north east across Hugh Town towards the site.

Distance from site: 810m

Bearing: 70°

GPS coordinate: Lat:49 54 46.8 N Long: 06 19 13.7 W Height 37m Our photo ref: 5980





Location:

View from near Power Plant looking north towards site

Distance from site: 240m

Bearing: 355°

GPS coordinate: Lat:49 54 48.9 N Long: 06 18 35.2 W Height 23m Our photo ref: IMG 7360



Viewpoint 15

Location:

View from the eastern end of The Strand looking east towards the site

Distance from site: 30m (edge), 100m (centre)
Bearing: 115°
GPS coordinate: Lat:49 54 57.7 N Long: 06 18 41.1 W
Height 8m Our photo ref: 5863



VIEWPOINT 16 See Photomontage D

View from Telegraph Hill looking west towards the road frontage of the site

GPS coordinate: Lat:49 54 58.7 N Long: 06 18 31.4 W Height 5m Our photo ref: IMG 5846



**VIEWPOINT 17** See Photomontage E Location:

View from A3111 looking south west toward the site near The Store

Distance from site: 230m

Bearing: 230°

GPS coordinate: Lat:49 55 0.8 N Long: 06 18 26.8 W Height 5m Our photo ref: IMG 6971



Location:

View from A3111 approaching Hugh Town from the East

Distance from site: 330m

Bearing: 240°

GPS coordinate: Lat:49 55 1.5 N Long: 06 18 20.9 W

Height 8m Our photo ref: IMG 7201



VIEWPOINT 19 See Photomontage F

Location:

View at Seat on Public Footpath near Porth Mellon Beach looking south west towards site

Distance from site: 230m

Bearing: 220°
GPS coordinate: Lat:49 55 2.0 N Long: 06 18 28.3 W
Height 6m Our photo ref: IMG 6749



VIEWPOINT 20 See Photomontage G

Location:

View from Public Footpath following the coast north of Porth Mellon Beach looking south west towards the site

Distance from site: 350m

Bearing: 205°

GPS coordinate: Lat:49 55 6.7 N Long: 06 18 29.1 W Height 7m Our photo ref: IMG 5717



Location:

View from Harrys Wall Battery looking south south west towards the site

Distance from site: 380m

Bearing: 210°

GPS coordinate: Lat:49 55 5.8 N Long: 06 18 24.7 W

Height 16m

Our photo ref: IMG 5811



Viewpoint 22


Location:

View from road in Porthloo, looking across beach towards the site.

Distance from site: 870m

Bearing: 190°

GPS coordinate: Lat:49 55 23.6 N Long: 06 18 27.9 W Height 15m Our photo ref: 5738



Location:

View from footpath running along the coast near the Club House looking south

Distance from site: 1.03km

Bearing: 180°

GPS coordinate: Lat:49 55 29.2 N Long: 06 18 37.3 W Height 17m Our photo ref: IMG 5754



Panorama at Viewpoint 23P

Location:

View from footpath running along the coast near the Club House looking south

Distance from site: 1.03km

Bearing: 180°

GPS coordinate: Lat:49 55 29.2 N Long: 06 18 37.3 W Height 17m Our photo ref: 5753-5758



Viewpoint 24

Location:

View looking south from near Carn Morval Point

Distance from site: 1.3km

Bearing: 170°

GPS coordinate: Lat:49 55 36.8 N Long: 06 18 43.6 W

Height 21m Our photo ref: 5763



Panorama at Viewpoint 24P

View looking south from near Carn Morval Point

Distance from site: 1.3km

Bearing: 170°

GPS coordinate: Lat:49 55 36.8 N Long: 06 18 43.6 W

Height 21m Our photo ref: 5762-57663



Location:

View from sea to the north of Carn Thomas looking south in the direction of the site

Distance from site: 1.14km

Bearing: 155°

GPS coordinate: Lat:49 55 30.9 N Long: 06 18 58.4 W Height 0m Our photo ref: IMG 7115-



View from sea to the north of Carn Thomas off Newfound Island looking south in the direction of the site

Distance from site: 745m

Bearing: 155°

GPS coordinate: Lat:49 55 17.5 N Long: 06 18 52.6 W
Height 0m Our photo ref: IMG 7140-sharpened



VIEWPOINT 27 See Photomontage H Location:

View from Airport Entrance –looking West North West towards Hugh Town

Distance from site: 1.07km

Bearing: 275°

GPS coordinate: Lat:49 54 52.3 N Long: 06 17 42.7 W

Height 33m Our photo ref: IMG 7382



Location:

View from St Marys Sound to south of the Garrison between Morning Point and Wras and Gugh looking north east towards the site

Distance from site: 1.38km

Bearing: 35°

GPS coordinate: Lat:49 54 19.0 N Long: 06 19 1.3 W Height 0m Our photo ref: IMG 7014



VIEWPOINT 29

Location:

View from the sea in Porth Cressa looking north east towards site

Distance from site: 770m

Bearing: 35°

GPS coordinate: Lat:49 54 32.9 N Long: 06 18 58.2 W Height 0m Our photo ref: IMG 7039



VIEWPOINT 30

Location:

View from sea off Old Town Bay looking north west in the direction of the site

Distance from site: 1.40km

Bearing: 315°

GPS coordinate: Lat:49 54 24.6 N Long: 06 17 47.0 W Height 0m Our photo ref: IMG 7058





VIEWPOINT 2 See Photomontage A Location:

View from Quay looking south east towards site

Distance from site: 545m

Bearing: 105°

GPS coordinate: Lat:49 55 0.7 N Long: 06 19 2.7 W Height 2m Our photo ref: IMG 5891




VIEWPOINT 9 See Photomontage B

Location:

View from the Battery near Garrison Gate looking east towards site

Bearing: 85°
GPS coordinate: Lat:49 54 55.0 N Long: 06 19 7.3 W
Height 19m Our photo ref: IMG 5904



VIEWPOINT 10 See Photomontage C Location:

View from Upper Benham Battery looking north east towards the site

Distance from site: 650m

Bearing: 65°

GPS coordinate: Lat:49 54 47.6 N Long: 06 19 5.7 W Height 15m Our photo ref: IMG 5941



VIEWPOINT 16 See Photomontage D

View from Telegraph Hill looking west towards the road frontage of the site

Bearing: 260°
GPS coordinate: Lat:49 54 58.7 N Long: 06 18 31.4 W
Height 5m Our photo ref: IMG 5846



VIEWPOINT 17 See Photomontage E

View from A3111 looking south west toward the site near The Store

Bearing: 230°

GPS coordinate: Lat:49 55 0.8 N Long: 06 18 26.8 W Height 5m Our photo ref: IMG 6971




VIEWPOINT 19 See Photomontage F Location:

View at Seat on Public Footpath near Porth Mellon Beach looking south west towards site

Distance from site: 230m

Bearing: 220°

GPS coordinate: Lat:49 55 2.0 N Long: 06 18 28.3 W Height 6m Our photo ref: IMG 6749



VIEWPOINT 20 See Photomontage G Location:

View from Public Footpath following the coast north of Porth Mellon Beach looking south west towards the site

Bearing: 205°
GPS coordinate: Lat:49 55 6.7 N Long: 06 18 29.1 W
Height 7m Our photo ref: IMG 5717



VIEWPOINT 27 See Photomontage H Location:

View from Airport Entrance –looking West North West towards Hugh Town

Distance from site: 1.07km

Bearing: 275°
GPS coordinate: Lat:49 54 52.3 N Long: 06 17 42.7 W
Height 33m Our photo ref: IMG 7382